CM 2969 CS-20-137

Inst: 202145005810 Date: 02/19/2021 Time: 11:47AM Page 1 of 13 B: 2435 P: 911, Doc Type: AGR John A. Crawford, Clerk of Court, Nassau County, By: RG, Deputy Clerk

After recording return to:

Nassau County School District Office of the Superintendent 1201 Atlantic Avenue Fernandina Beach, FL 32034

Application Number: 2020SCR0018 Project Name: East Nassau Wildlight Phase 1C-2

#### PUBLIC SCHOOL CONCURRENCY PROPORTIONATE SHARE MITIGATION AGREEMENT


THIS PUBLIC SCHOOL CONCURRENCY PROPORTIONATE SHARE MITIGATION AGREEMENT ("Agreement"), is entered into by and between THE SCHOOL DISTRICT OF NASSAU COUNTY, a body corporate and political subdivision of the State of Florida, hereinafter referred to as "School District;" NASSAU COUNTY, Florida, a political subdivision of the State of Florida, hereinafter referred to as "County" and Wildlight LLC, a limited liability company of the State of Delaware, whose address is One Rayonier Way, Wildlight, Florida 32097, hereinafter referred to as "Applicant", together referred to as the "Parties."

#### **RECITALS:**

WHEREAS, in order to implement a system of school concurrency as provided in the Public School Facilities Element of the Nassau County 2030 Comprehensive Plan (the "Public School Facilities Element"), the School District, Nassau County, and the municipalities within Nassau County have entered into that certain "Amended Interlocal Agreement For Public School Facility Planning," dated as of August 2008 (the "Interlocal Agreement"); and

WHEREAS, the County and the School District have adopted and implemented a public school concurrency management system to assure the future availability of public school facilities to serve new development consistent with level of service standards ("Level of Service" and "Level of Service Standards") required in the current Interlocal Agreement and the Public School Facilities Element; and

WHEREAS, pursuant to Section 10 of the Interlocal Agreement, Section 08.05 of the Public School Facilities Element, and Section 163.3180, Florida Statutes, an Applicant submitting a development permit application for residential development requiring a subdivision plat approval, site plan approval, or the functional equivalent that will generate additional students in a concurrency service area, as established in the Public School Facilities Element, in which there is insufficient capacity to accommodate the anticipated additional students must enter into a proportionate share mitigation agreement and provide proportionate share mitigation to ensure that



Inst: 202145005810 Date: 02/19/2021 Time: 11:47AM Page 1 of 13 B: 2435 P: 911, Doc Type: AGR John A. Crawford, Clerk of Court, Nassau County, By: RG, Deputy Clerk

After recording return to:

Nassau County School District Office of the Superintendent 1201 Atlantic Avenue Fernandina Beach, FL 32034

[SPACE ABOVE THIS LINE FOR RECORDING DATA]
Application Number: 2020SCR0018
Project Name: East Nassau Wildlight Phase 1C-2
PUBLIC SCHOOL CONCURRENCY
PROPORTIONATE SHARE MITIGATION AGREEMENT

THIS PUBLIC SCHOOL CONCURRENCY PROPORTIONATE SHARE MITIGATION AGREEMENT ("Agreement"), is entered into by and between THE SCHOOL DISTRICT OF NASSAU COUNTY, a body corporate and political subdivision of the State of Florida, hereinafter referred to as "School District;" NASSAU COUNTY, Florida, a political subdivision of the State of Florida, hereinafter referred to as "County" and Wildlight LLC, a limited liability company of the State of Delaware, whose address is One Rayonier Way, Wildlight, Florida 32097, hereinafter referred to as "Applicant", together referred to as the "Parties."

#### **RECITALS:**

WHEREAS, in order to implement a system of school concurrency as provided in the Public School Facilities Element of the Nassau County 2030 Comprehensive Plan (the "Public School Facilities Element"), the School District, Nassau County, and the municipalities within Nassau County have entered into that certain "Amended Interlocal Agreement For Public School Facility Planning," dated as of August 2008 (the "Interlocal Agreement"); and

WHEREAS, the County and the School District have adopted and implemented a public school concurrency management system to assure the future availability of public school facilities to serve new development consistent with level of service standards ("Level of Service" and "Level of Service Standards") required in the current Interlocal Agreement and the Public School Facilities Element; and

WHEREAS, pursuant to Section 10 of the Interlocal Agreement, Section 08.05 of the Public School Facilities Element, and Section 163.3180, Florida Statutes, an Applicant submitting a development permit application for residential development requiring a subdivision plat approval, site plan approval, or the functional equivalent that will generate additional students in a concurrency service area, as established in the Public School Facilities Element, in which there is insufficient capacity to accommodate the anticipated additional students must enter into a proportionate share mitigation agreement and provide proportionate share mitigation to ensure that

CM2969

WHEREAS, applicants must submit a development permit application to the County along with a School Impact Analysis that identifies the proposed location of the residential development, the number of dwelling units that will be created, a phasing schedule (if applicable), and age restrictions for occupancy (if any) as well as all other information required pursuant to the Interlocal Agreement and Public School Facilities Element; and

WHEREAS, Applicant is the fee simple owner of that certain tract of land (a portion or all of Parcel Number 44-2N-0000-0001-0350, a portion of 50-3N-27-0000-0001-0370 and a portion of 44-2N-27-0000-0001-0360), consisting of  $65.99_{\pm}$  acres and located in the Yulee South Concurrency Service Area specified in the Public School Facilities Element, which property is more particularly described on Exhibit "A," attached hereto and incorporated herein by reference (the "Property"), which such Property location is further illustrated by a map attached hereto as Exhibit "B," and incorporated herein by reference; and

WHEREAS, the Applicant has submitted a development permit application and School Impact Analysis to County in connection with a proposal to obtain a subdivision plat approval in order to develop up to 125 new single-family detached residential dwelling units on the Property (the "Development Permit Application"), which such Development Permit Application and School Impact Analysis have been forwarded to the School District; and

WHEREAS, the School District has reviewed and evaluated the Applicant's Development Permit Application and School Impact Analysis as required by the Interlocal Agreement; and

WHEREAS, the School District has determined that at the time of this Agreement, based on the current adopted Level of Service Standards, adequate middle and high school capacity is available within the applicable Concurrency Service Area and any contiguous Concurrency Service Areas to accommodate the middle and high school students the Development Permit Application is anticipated to generate for the proposed dwelling units; and

WHEREAS, the School District has determined that based on the current adopted Level of Service Standards, there is insufficient elementary school capacity within the applicable Concurrency Service Area and any contiguous Concurrency Service Areas, including any anticipated new school capacity that will be available in the first three (3) years of the current School District Educational Facilities Plan, to accommodate the anticipated number of public school students that the Development Permit Application will generate and that available school capacity will not be in place or under actual construction within three (3) years after the approval of the Development Permit Application; and

WHEREAS, approving the Development Permit Application without requiring Proportionate Share Mitigation for the impacts of the proposed new dwelling units will result in a failure of the adopted Level of Service Standards; and

WHEREAS, the Applicant has agreed to enter into this Agreement with the School District and County to provide Proportionate Share Mitigation proportionate to the demand for Public School Facilities to be created by the Development Permit Application, as more particularly set forth herein; and

CM2969

WHEREAS, the Parties agree that public school concurrency shall be satisfied by the Applicant's execution and full performance of this legally binding Agreement to provide mitigation proportionate to the demand for public school facilities to be created by the residential dwelling units proposed in the Development Permit Application ("Proportionate Share Mitigation").

NOW, THEREFORE, in consideration of the foregoing, the mutual covenants contained herein, and other good and valuable consideration, the receipt and sufficiency of which are hereby acknowledged, the Parties hereto, intending to be legally bound, agree as follows:

**SECTION 1. INCORPORATION OF RECITALS.** The foregoing recitals are true and correct and are hereby incorporated into this Agreement by this reference as if fully set forth herein.

**SECTION 2. DEFINITION OF MATERIAL TERMS.** Any capitalized terms used herein but not defined shall have the meaning attributed to such term in the Interlocal Agreement, as the context may require.

#### SECTION 3. LEGALLY BINDING COMMITMENT.

(A) This Agreement constitutes a legally binding commitment by the Applicant to mitigate for the impacts of the new residential dwelling units for which the Applicant is seeking approval pursuant to the Development Permit Application and satisfies the requirements of the Interlocal Agreement and Public School Facilities Element.

(B) The Parties agree that this Agreement satisfies the requirements of Section 163.3180(6)(h), Florida Statutes, as a legally binding commitment to provide mitigation proportionate to the demand for public school facilities to be created by the residential development proposed in the Development Permit Application.

**SECTION 4. PROPORTIONATE SHARE MITIGATION.** The Applicant shall provide Proportionate Share Mitigation in order to meet the demand for school capacity created by the proposed residential development, and to provide for capacity for 18.8125 elementary students, as follows, in accordance with Section 10.6 of the Interlocal Agreement and Section 09.03 of Public School Facilities Element:

(A) The payment of a total amount of SIX HUNDRED TWENTY-THREE THOUSAND, SIX HUNDRED SEVENTY-TWO DOLLARS AND NO/100 (\$623,672) for the Development Permit Application, which equates to FOUR THOUSAND, NINE HUNDRED EIGHTY-NINE DOLLARS AND 38/100 (\$4,989.38) per dwelling unit as an appropriate proportionate share payment to enable the School District to maintain the Level of Service Standard for school capacity in the affected Concurrency Service Area or Concurrency Service Areas.

3

(B) This proportionate share payment shall occur at the time of and be a condition precedent for the issuance by County of, a Certificate of Concurrency as provided in Section 6. This payment shall be made directly to the School District.

**SECTION 5. USE OF PROPORTIONATE SHARE MITIGATION.** The School District shall direct any and all Proportionate Share Mitigation, provided in Section 4 above, to a school capacity project identified in the financially feasible five (5) year district work plan of the School District Educational Facilities Plan which mitigates the impacts from the proposed residential development in the Development Permit Application. If such a school capacity project does not exist in the School District Educational Facilities Plan, the School District may, in its sole discretion, add a school capacity project to mitigate the impacts from the proposed residential development, as provided in Section 10.6 of the Interlocal Agreement.

#### SECTION 6. CONCURRENCY RESERVATION.

(A) Upon final execution of this Agreement by all Parties hereto, the School District shall issue a School Concurrency Reservation Letter documenting that capacity will be available for the proposed residential development in the Development Permit Application. The County shall be entitled to rely on the School Concurrency Reservation Letter in its review and issuance of a Certificate of Concurrency for the proposed development; provided that nothing herein shall require the County to issue a Certificate of Concurrency for the Development Permit Application if the Applicant has otherwise failed to satisfy the requirements of the County's land development regulations.

(B) The duration and effect of any Certificate of Concurrency relating to the development provided in the Development Permit Application shall be in accordance with the Interlocal Agreement and Public School Facilities Element; however, in no event shall this School Concurrency Reservation Letter, a Certificate of Concurrency, or any capacity reservation based on the same, continue to be effective if the Applicant fails to perform its obligations under this Agreement.

#### **SECTION 7. IMPACT FEE CREDIT.**

(A) Any Proportionate Share Mitigation paid pursuant to this Agreement shall be credited on a dollar-for-dollar basis at fair market value toward any Educational System Impact Fees due for the same residential development included in the Development Permit Application, as provided in Section 10.7 of the Interlocal Agreement or as provided in Section 163.31801, Florida Statutes, as it is in effect on the Effective Date of this Agreement.

(B) The School District shall notify the County of the amount of the above described Proportionate Share Mitigation, which fair market value is SIX HUNDRED TWENTY-THREE THOUSAND, SIX HUNDRED SEVENTY-TWO DOLLARS AND NO/100 (\$623,672) and shall request that the County grant Educational System Impact Fees credit in such amount on behalf of the Applicant upon receipt of the Proportionate Share Mitigation. An entity that later applies for a building permit for any of the dwelling units included in the Development Permit Application shall obtain an assignment of all or a portion of the above mentioned Educational System Impact Fee credits from the Applicant and submit such assignment to the School District and County at

CM2969

the time the Educational Impact Fee is due in order to drawdown from the Educational System Impact Fee credits provided herein, for so long as the Applicant has any remaining Educational System Impact Fee credits. The Parties agree that all the requirements, including those in the Nassau County Comprehensive Impact Fee Ordinance, for the Applicant to receive the Educational System Impact Fee credits set forth herein for the Development Permit Application have been satisfied.

CM2969

(C) Nothing in this Agreement shall be deemed to require the County to continue to levy or collect Educational System Impact Fees or, if levied, to maintain them at any certain level.

**SECTION 8. NO GUARANTEE OF LAND USE.** Nothing in this Agreement shall require County to approve the Development Permit Application.

**SECTION 9. TERMINATION.** This Agreement shall terminate and Applicant shall forfeit any administrative application fees paid under the following circumstances, unless the County and the School District agree to an extension of the Certificate of Concurrency provided to the Applicant:

(A) The County does not approve the Development Permit Application within one hundred eighty (180) days of the Effective Date of this Agreement. In such event, all Proportionate Share Mitigation paid by the Applicant shall be refunded to the Applicant.

(B) The Certificate of Concurrency expires in accordance with Section 9.9 of the Interlocal Agreement. In such case, this Agreement shall be terminated and any encumbered capacity shall become unencumbered. The Applicant will not be entitled to a refund of Proportionate Share Mitigation paid under this Agreement, but the value of the Proportionate Share Mitigation that may be required for future residential development on the same property.

**SECTION 10. NOTICES.** Any notice delivered with respect to this Agreement shall be in writing and be deemed to be delivered (whether or not actually received) (i) when hand delivered to the person(s) hereinafter designated, or (ii) upon deposit of such notice in the United States Mail, postage prepaid, certified mail, return receipt requested, addressed to the person at the address set forth opposite the party's name below, or to such other address or other person as the party shall have specified by written notice to the other party delivered in accordance herewith:

School Board:

Nassau County School District Office of the Superintendent 1201 Atlantic Avenue Fernandina Beach, FL 32034

Owner/Applicant;

Wildlight LLC Attention: Wes Hinton One Rayonier Way Wildlight, Florida 32097

County:

Nassau County Administrator 96135 Nassau Place, Suite 6 Yulee, FL 32097

**SECTION 11. CAPTIONS AND PARAGRAPH HEADINGS.** Captions and paragraph headings contained in this Agreement are for convenience and reference only. They in no way define, describe, extend or limit the scope or intent of this Agreement.

CM2969

**SECTION 12. DEFAULT.** If any party to this Agreement materially defaults under the terms hereof, then a non-defaulting party shall give the defaulting party thirty (30) days' notice and a right to cure such breach. Should the Applicant of the property described herein fail to timely cure a default in meeting their obligations set forth herein, the School Concurrency Reservation Letter and Certificate of Concurrency, issued based upon payment and/or performance hereunder, shall be voided and the Applicant and the property described herein shall lose their right to concurrency under this Agreement and their right to Educational System Impact Fee credits under this Agreement. Further, in the case of such default, any development upon that property dependent upon such certificate will be stopped, until and unless the Agreement is reinstated or the default is cured or capacity becomes available and is granted through an appropriate application. Should County or School District fail to timely cure a default in meeting their obligations set forth herein, Applicant may seek any and all remedies available to it in law or equity.

**SECTION 13. NO WAIVER.** No waiver of any provision of this Agreement shall be effective unless it is in writing and signed by the party against whom it is asserted. Any such written waiver shall only be applicable to the specific instance to which it relates and shall not be deemed to be a continuing or future waiver.

**SECTION 14. EXHIBITS.** All Exhibits attached hereto are a part of this Agreement and are fully incorporated herein by this reference.

**SECTION 15. AMENDMENTS.** No modification, amendment, or alteration in the terms or conditions contained herein shall be binding upon the parties hereto unless in writing and executed by all the Parties to this Agreement.

**SECTION 16. ASSIGNMENT, TRANSFER OF RIGHTS.** The Applicant may assign its rights, obligations and responsibilities under this Agreement to a third-party purchaser of all or any part of fee simple title to the Property; provided, however, that any such assignment shall be in writing and shall require the prior written consent of all of the Parties hereto. Such consent may be conditioned upon the receipt by the other parties hereto of the written agreement of the assignee to comply with conditions and procedures to aid in the monitoring and enforcement of the assignee's performance of the Applicant's obligations with regard to Proportionate Share Mitigation under this Agreement. The assignor under such assignment shall furnish the Parties with a copy of the written assignment within ten (10) days of the date of execution of same.

**SECTION 17. COUNTERPARTS.** This Agreement may be signed in counterparts, each of which may be deemed an original, and all of which together constitute one and the same agreement.

6

**SECTION 18. RECORDING OF THIS AGREEMENT.** The School District agrees to record this Agreement, at Applicant's expense, within fourteen (14) days after the Effective Date, in the Public Records of Nassau County, Florida.

CM2969

**SECTION 19. ENTIRE AGREEMENT.** This Agreement sets forth the entire agreement among the Parties with respect to the subject matter addressed herein, and it supersedes all prior and contemporaneous negotiations, understandings and agreements, written or oral, among the Parties.

**SECTION 20. SEVERABILITY.** If any provision of this Agreement is declared invalid or unenforceable by a court of competent jurisdiction, the invalid or unenforceable provision will be stricken from the Agreement, and the balance of the Agreement will remain in full force and effect as long as doing so would not affect the overall purpose or intent of the Agreement.

**SECTION 21. APPLICABLE LAW.** This Agreement and the provisions contained herein shall be construed, controlled, and interpreted according to the laws of the State of Florida and in accordance with the Nassau County Code and venue for any action to enforce the provisions of this Agreement shall be in the Fourth Judicial Circuit Court in and for Nassau County, Florida.

**SECTION 22. ATTORNEY'S FEES.** In the event any party hereto brings an action or proceeding, including any counterclaim, cross-claim, or third party claim, against any other party hereto arising out of this Agreement, each party in such action or proceeding, including appeals therefrom, shall be responsible for its own attorney fees.

**SECTION 23. EFFECTIVE DATE.** The effective date of this Agreement shall be the date when the last one of the parties has properly executed this Agreement as determined by the date set forth immediately below their respective signatures (the "Effective Date").

IN WITNESS WHEREOF, the Parties have caused this Agreement to be executed by their respective duly authorized representatives on the dates set forth below each signature:

[REST OF PAGE INTENTIONALLY LEFT BLANK]

## SCHOOL DISTRICT

(seal)

THE SCHOOL DISTRICT OF NASSAU COUNTY, FLORIDA

By Anna Martin

Donna Martin ,Chair

14\_ day of Joneory\_, 2021.

Approved as to Form:

Brett Steger School District Attorney

16th day of anuary \_, 2021\_.

ATTEST:

Superinten chools

#### APPLICANT

Signed, witnessed, executed and acknowledged on this 9th day of December, 2020.


WILDLIGHT LLC, a Delaware LLC By: RAYDIENT LLC (dba in Florida as RAYDIENT PLACES + PROPERTIES LLC), a Delaware LLC, its sole member

By: Print Name: JOHN R. CAMPBELL

Title: Vice President

### STATE OF FLORIDA) COUNTY OF NASSAU

The foregoing instrument was acknowledged before me by means of  $\forall$  physical presence or  $\Box$  online notarization this  $4^{th}$  day of December 2020, by this day December online notarization of 2020, by JOHN R. CAMPBELL Vice President of RAYDIENT LLC (dba in the Florida as RAYDIENT PLACES + PROPERTIES LLC), a Delaware limited liability company, the sole member of WILDLIGHT LLC, a Delaware limited liability company, on behalf of the limited liability companies. 1 ) 11



any sind	0.	
(Print Name	Crystal L. Co	bok
NOTARY PUB		
State of Flo		at Large
Commission #	HH Glolus	
My Commission		
He/she is [check	one]: /	and a second s
Personally Know	wn 🗸	
OR Produced I.I	D	
Type of Identific	cation Produced	

Certificate No.

9

WHINESSES Sounde K	Ainville
Regardo	Sigder

MART	Y, FLORIDA	NASSAU	NAS
By:	W		By:_

COUNTY

	Thomas R. Ford	, Chair
8th	day of February	, 2020 <sup>1</sup>

CM2969

D

ATTEST:

Clerk of Court Jøhn A. Crawford

Approved as to Form: Michael S. Mullin

, County Attorney

0 - 1-		Echmunomer	
8th	1	February	20201
	day of		. 20201

Crystol L. Crak

#### Exhibit A – Legal Description

CM2969

A parcel of land, being a portion of the Heirs of E. Waterman Mill Grant, Section 44, Township 2 North, Range 27 East and being a portion of the Heirs of E. Waterman Mill Grant, Section 50, Township 3 North, Range 27 East, all in Nassau County, Florida, and being more particularly described as follows:

Begin at the Northeast corner of East Nassau - Wildlight Phase 1c - 1 as recorded in Plat Book 2347, Pages 1911, 1912, 1913, 1914 and 1915 of the Public Records of Nassau County, Florida said point being on the Southeasterly Right of Way line of Curiosity Avenue (90 foot Right of Way) as described in Official Record Book 2152, Page 1121 of the Public Records of Nassau County, Florida said point also being on a curve, concave Northwest, having a radius of 1542.00 feet and a central angle of 19°18'39"; thence on said Southeasterly Right of Way line and on the arc of said curve for the next 4 courses, a distance of 519.71 feet said arc being subtended by a chord which bears N 62°45'08 E, a distance of 517.25 feet to the curves end; thence N 53°05'49" E, a distance of 35.48 feet to the beginning of a curve, concave Southeast, having a radius of 1458.00 feet and a central angle of 7°21'37"; thence on the arc of said curve, a distance of 187.30 feet said arc being subtended by a chord which bears N 56°46'37" E, a distance of 187.17 feet to the curves end; thence N 29°32'34" W, a distance of 81.00 feet to the beginning of a curve, concave Southeast, having a radius of 1539.00 feet and a central angle of 11°14'34"; thence departing said Southeasterly Right of way line and on the arc of said curve, a distance of 301.99 feet said arc being subtended by a chord which bears N 66°04'43" E, a distance of 301.50 feet to the curves end; thence N 71°42'00" E, a distance of 127.30 feet; thence N 75°11'00" E, a distance of 74.06 feet; thence N 71°42'00" E, a distance of 55.24 feet to the beginning of a curve, concave Southeast, having a radius of 2033.00 feet and a central angle of 15°20'00"; thence on the arc of said curve, a distance of 544.07 feet. said arc being subtended by a chord which bears N 79°22'00" E, a distance of 542.44 feet to the curves end; thence N 87°02'00" E, a distance of 776.63 feet to the beginning of a curve, concave Southerly, having a radius of 1033.00 feet and a central angle of 00°42'37"; thence on the arc of said curve, a distance of 12.80 feet said arc being subtended by a chord which bears N 87°23'18" E, a distance of 12.80 feet to a point on the Westerly Right of Way line of Florida Power and Light Company (110 foot Easement as recorded in Official Record Book 273, Page 551); thence on said Westerly Right of Way line, S 31°50'32" E, a distance of 91.25 feet; thence departing said Westerly Right of Way line, S 83°27'07" W, a distance of 101.58 feet; thence S 62°32'01" W, a distance of 79.11 feet; thence S 03°59'54" W, a distance of 228.24 feet; thence S 36°37'12" E, a distance of 37.06 feet; thence S 01°34'30" E, a distance of 154.10 feet; thence S 15°34'40" E, a distance of 60.13 feet; thence S 36°45'46" E, a distance of 75.31 feet; thence S 21°04'05" E, a distance of 9.13 feet to the beginning of curve, concave Northwest, having a radius of 1746.50 feet and a central angle of 06°35'32"; thence on the arc of said curve, a distance of 200.94 feet said arc being subtended by a chord which bears S 21°23'14" W, a distance of 200.83 feet to the curves end; thence S 24°41'00" W, a distance of 123.84 feet; thence S 46°14'01" W, a distance of 54.25 feet; thence S 79°52'34" W, a distance of 135.74 feet; thence N 87°22'44" W, a distance of 111.52 feet; thence N 71°22'04" W, a distance of 146.28 feet; thence S 21°11'55" W, a distance of 181.26 feet; thence S 32°52'00" W, a distance of 139.06 feet; thence S 48°30'00" W, a distance of 103.12 feet; thence N 78°08'16" W, a distance of 42.28 feet; thence S 87°53'58" W, a distance of 92.75 feet; thence S 27°39'50" W, a distance of 141.02 feet; thence S 79°41'55" W, a distance of 72.83 feet; thence S 12°48'00" W, a distance of 208.82 feet; thence S 72°26'47" E, a distance of 10.00 feet; thence S 17°33'13" W, a distance of 35.00 feet; thence N 72°26'47" W, a distance of 10.00 feet; thence S 20°24'00" W, a distance of 158.48 feet; thence S 24°23'46" W, a distance of 115.28 feet to a point on the Northerly line of East Nassau – Wildlight Phase 1a as recorded in Plat Book 8, Pages 203 – 213 of the Public Records of Nassau County, Florida; thence on said Northerly line for the next 15 courses, N 68°29'37" W, a distance of 8.84 feet to the beginning of a curve, concave Northwest, having a radius of 180.50 feet and a central angle of 3°57'11"; thence on the arc of said curve, a distance of 12.45 feet said arc being subtended by a chord which bears N 19°31'48" E, a distance of 12.45 feet to the curves end; thence N 72°26'47" W, a distance of 63.00 feet to the beginning of a curve, concave Northwest, having a radius of 117.50 feet and a central angle of 11°28'39"; thence on the arc of said curve, a distance of 23.54 feet said arc being subtended by a chord which bears S 23°17'32" W, a distance of 23.50 feet to a point of reverse curvature of a curve having a radius of 332.50 feet and a central angle of 8°26'29"; thence on the arc of said curve, a distance of 48.99 feet said arc

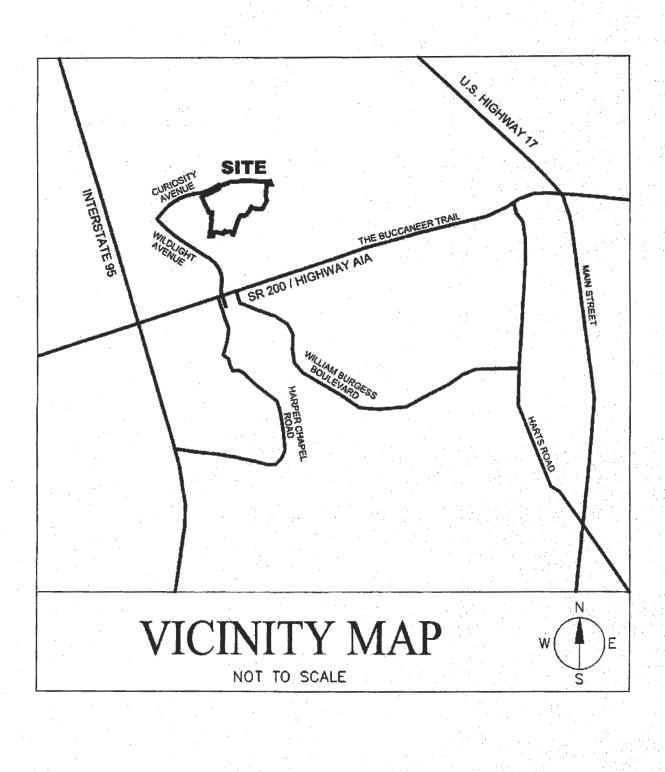
being subtended by a chord which bears S 24°48'37" W, a distance of 48.94 feet to the curves end; thence N 72°30'30" W, a distance of 128.87 feet; thence S 37°32'12" W, a distance of 69.04 feet; thence S 17°33'13" W, a distance of 47.59 feet; thence N 82°32'07" W, a distance of 88.50 feet; thence N 86°30'34" W, a distance of 88.50 feet; thence S 89°30'59" W, a distance of 88.50 feet; thence S 85°32'32" W, a distance of 88.50 feet; thence S 05°53'13" E, a distance of 120.00 feet; thence S 81°27'05" W, a distance of 83.40 feet; thence S 77°20'10" W, a distance of 47.12 feet; thence N 00°33'25" E, a distance of 565.59 feet; thence N 12°16'34" W, a distance of 109.41 feet; thence N 00°34'00" E, a distance of 180.00 feet; thence S 85°51'30" W, a distance of 74.70 feet; thence S 76°01'00" W, a distance of 31.79 feet; thence N 30°51'00" W, a distance of 659.92 feet to the Point of Beginning.

CM2969

Containing 65.99 acres more or less.

## Exhibit B – Vicinity Map

CM2969



# John A. Crawford

## Clerk of the Circuit Court Nassau County

#### 76347 Veterans Way Yulee, FL 32097

## Official Records Receipt Recording

				Username:	rgoodwin
				Changed By:	rgoodwin
Receipt#:	202103639	Payee N	ame: GREG JONES		
Receipt Date:	02/19/2021				
			,		
Instrument(s):	202145005810-BK	(2435/PG911-923-A	GREEMENT		
Details					
Indexing @ 1st 4 Na	am			\$0.00	
Recording @ 1st=\$				\$24.70	
Recording @ 1st=\$2 A Recording @ 1st=\$5 A				\$26.00 \$53.00	
Recording @ 1st=.1				\$1.30	
Trust Fund @ 1st=\$	51	· · · · · · · · · · · · · · · · · · ·		\$7.00	
Receipt Total:		\$112.00			
Amount Tendered: Amount Paid (inclu		\$112.00 \$115.92			
Overage:		\$0.00			
Overage:		\$0.00			
Overage: Credit Card		\$0.00 \$112.00	30481477		
-	Auth. Code:		30481477 Tender:		
	Auth. Code: Card:				
			Tender:		

There is a non-refundable 3.5% fee per transaction to provide for this service.